

## Odessa Groundwater Replacement Program (OGWRP)

Jon Erickson, Development Coordinator East Columbia Basin Irrigation District (ECBID)



## **Current OGWRP Construction**

## EL 86.4

- 5,502 acres
- 13 Entities
- 2025 Delivery
- HDPE/FRP Pipe
- Gravity Delivery
- \$11.5 Million
- State/LO funding











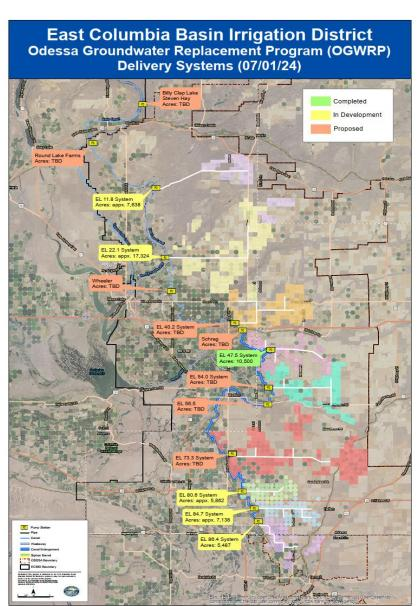
# **Upcoming Construction Efforts**

## Orman Johnson Pumping Plant EL 84.7 Delivery System

- 7,138 acres in capacity
- Start procurement 2025 est.
- \$40 Million (with electrical services)
- Combination of State / OCR, Federal NRCS RCPP and Landowner Funding

#### **EL 80.6 Delivery System**

- 5,862 acres
- Start Procurement 2025 est.
- \$35 Million (with electrical services)
- Combination of State / OCR, Federal NRCS RCPP and Landowner Funding





<sup>\*\*</sup>remaining capacity available on both delivery systems.

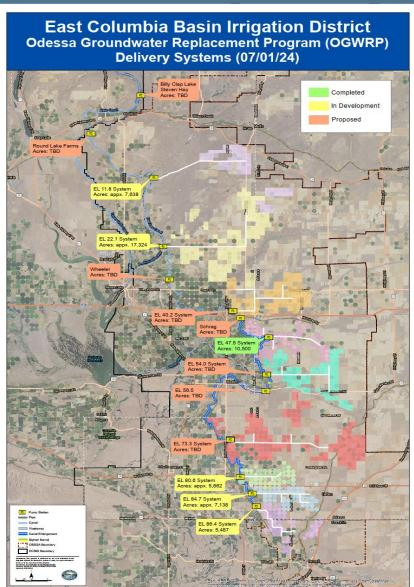
## Other Delivery Systems being designed

#### **EL 11.8 Delivery System**

- 7,638 acres in capacity
- Searching for funding
- \$70+ Million
- Landowner and ECBID funded

#### **EL 22.1 Delivery System**

- 17,324 acres
- Searching for funding
- \$86+ Million
- State/OCR and Landowner Funded

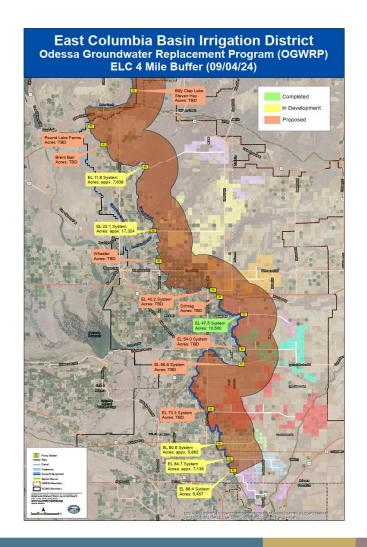




# **Systems Requested**

- Buck Run Anticipated out of Billy Clap
- Round Lake Farms
- EL 40.2
- Wheeler Corridor
- Schrag
- EL 54
- EL 56.5
- EL 73.3

\*\*Delivery Systems and acres are TBD and under review with ECBID staff and Board of Directors through the remaining acres evaluation efforts ongoing to date.





## Remaining Acres Evaluation

### **ECBID Board Direction to Staff**

- 4 mile ELC buffer
- \$2/acre processing fee
- \$100/acre Landowner participation
- Landowner survey to identify requests
- 4,100 acre per entity allotment (subject to change)



## East Columbia Basin Irrigation District Odessa Groundwater Replacement Program (OGWRP) ELC 4 Mile Buffer (09/04/24) Billy Clap Lake Steven Hay Acres: TBD Completed In Development Proposed Brent Bair Acres: TBD EL 11.8 System Acres: appx. 7,638 EL 22.1 System Acres: appx. 17,324 EL 40.2 System Acres: TBD Schrag EL 80.6 System Acres: appx. 5,862 Pump Station Pipe Cornel EL 84.7 System Acres: appx. 7,138 Canal Enlarg Acres: 5,457



## **Funding Efforts**

- PL-566 / Small Watershed Plan (Plan is under development)
- Continued RCPP support from ECBID Board of Directors
- Continued State Funding requests
- ECBID Board of Directors electing to take on debt (Municipal Bonds)



# That's a wrap! Any questions?

Jon Erickson Development Coordinator

jerickson@ecbid.org

509-488-9671 x 135

